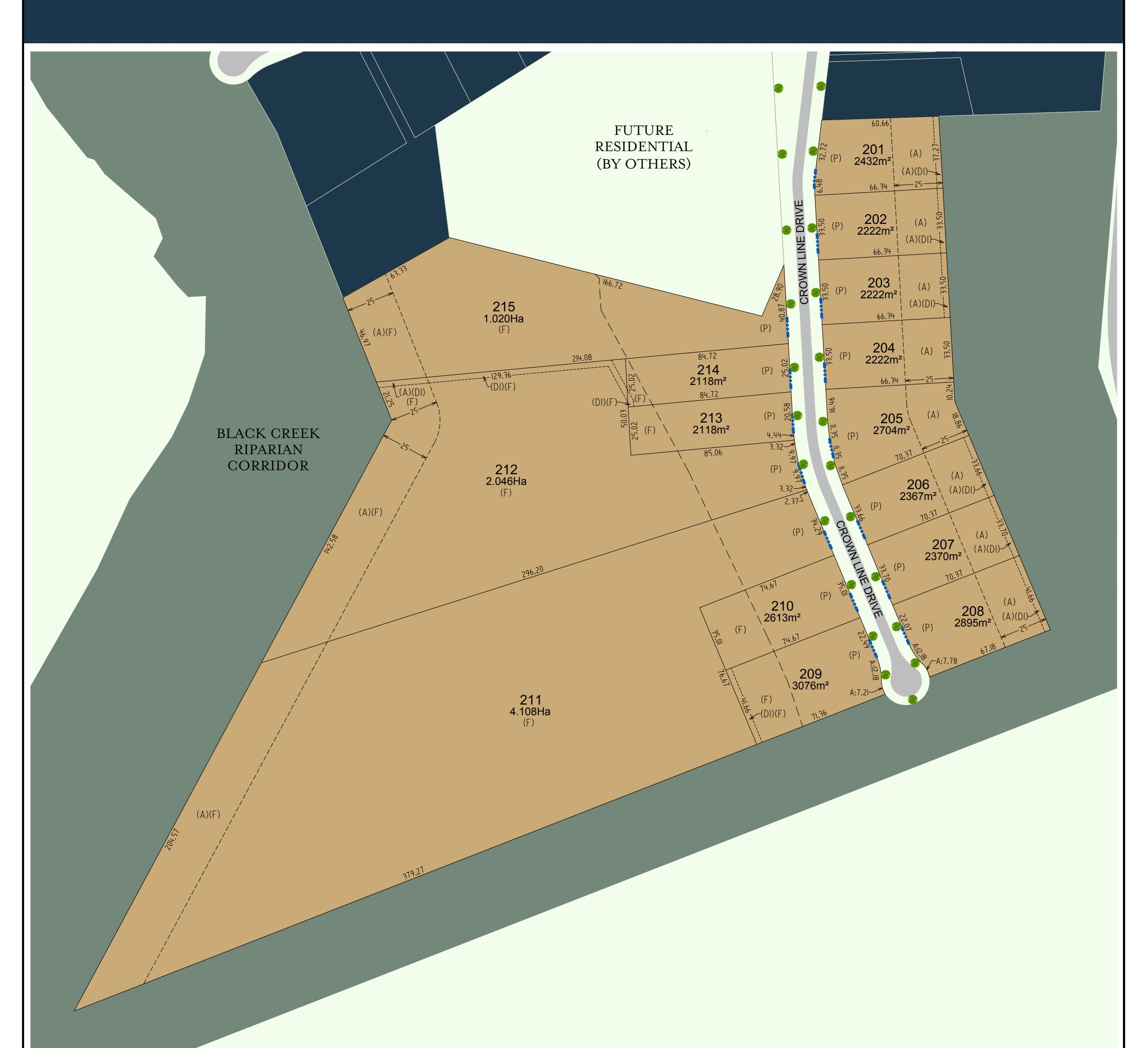
## THE AREA HUNTER VALLEY



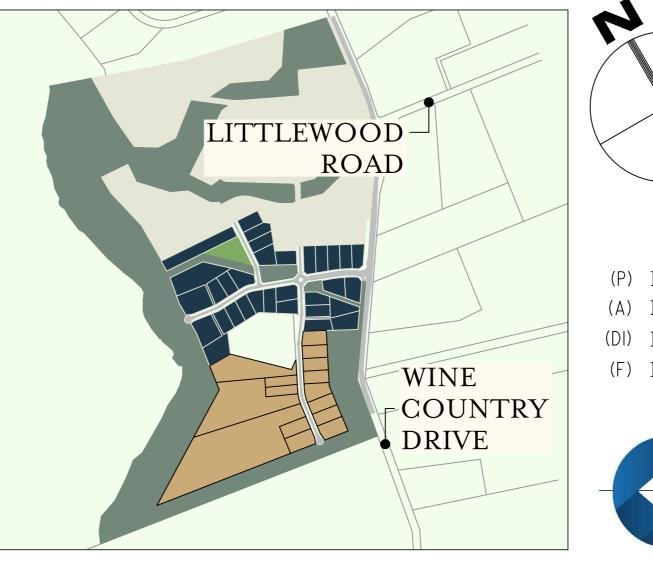
Aproximate Driveway & Entry Feature Location

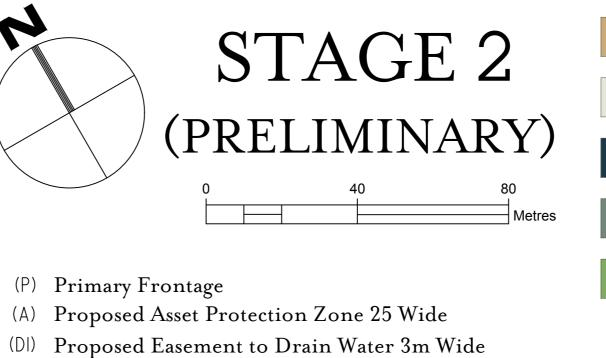
All easements, dimensions and areas are subject to survey. The particulars on this brochure are supplied for information only and should not be taken as a representation in any respect on the part of the vendor or its agent.

SD	DM	MM	BC	PD
$\checkmark$	$\checkmark$	$\checkmark$	$\checkmark$	$\checkmark$

NOTE: Refer to Stage 2 Disclosure Plan for details on lot levels, retaining walls and services.

VER:15/07/2022





(F) Proposed Restriction on the use of land



Aria - Stage 2
Future Residential
Previously Released
Riparian/Stormwater Corridors Or Buffer Areas
Local Park



20421 STG 2 SALE PLANS (4).dwg Plot